Rowley Shoals and Mermaid Reef marine parks



Visitor guide



Department of **Biodiversity, Conservation and Attractions**Department of **Primary Industries and Regional Development**





Download this guide and take it with you.



The Rowley Shoals – one of the most remote and pristine marine areas in the world

The Rowley Shoals are located approximately 300km (160 nautical miles) west of Broome and include the State-managed Rowley Shoals Marine Park and the Commonwealth-managed Mermaid Reef Marine Park. Together the parks protect a chain of three coral atolls, Clerke Reef, Mermaid Reef and Imperieuse Reef, at the edge of Australia's continental shelf.

Mermaid Reef, the most northerly atoll, rises from depths of around 440m, Clerke Reef from 390m and Imperieuse Reef from 230m. The three atolls are strikingly similar in dimension, shape, orientation and distance apart. Each atoll is pear-shaped with a north-south orientation and approximately 14–18km long and 7.5–9.5km wide. These atolls produce spectacular intertidal and subtidal coral reefs which provide a home for fish, eels, sharks, manta rays and turtles as well as invertebrates including giant clams, sea stars, urchins, sea cucumbers and nudibranchs. They are tropical 'aquariums' in the middle of the ocean.

In 1818, Captain Phillip Parker King named the area Rowley Shoals after Captain Rowley who first sighted the atolls in 1800. The three atolls were named after the ships *Imperieuse* and *Mermaid*, and the third one after Captain Clerke.



Caring for the marine parks

Marine parks are there for everyone to enjoy but we all have a role to play to keep them healthy. Please help look after the Rowley Shoals by following a few simple rules:

Dispose of waste properly

Take all your litter home with you – plastics and fishing line can harm and kill marine wildlife.

Pay attention to waste management regulations and appropriate discharge zones. You may not discharge any grey or black water (even if treated) in the lagoons or within 1.85km (1 NM) of the reef edge. Do not discard rubbish of any kind (including food scraps) in the lagoons or within 5.56km (3 NM) of the reef edge. These rules align with State regulations.

No camping or lighting of fires

Only access Bedwell and Cunningham Islands during daylight hours and high tide conditions.

When accessing the islands please do not drag your vessel onto the beach. Camping and the lighting of fires are not permitted.

Protect nesting birds

Don't build nesting shelters for the red-tailed tropic birds as they are prone to collapse, potentially harming or killing chicks, eggs and adults.

Stay at least 10m from nesting or resting birds – disturbing animals during these important times can lead to the death of their young.







- Protect the coral by not walking on exposed reef.
- Take part in Coral Watch and help collect valuable coral health data, visit coralwatch.org

Look but don't take

 Don't collect shells or specimens from any of the islands or reefs

Look after wildlife

- Don't feed the fish or other wildlife as it can lead to aggression and dependence on unnatural food sources.
- A licence is required from Parks and Wildlife Service to fly a drone in the Rowley Shoals Marine Park for commercial purposes. A licence is required from

Parks Australia if flying a drone for recreational or commercial purposes in Mermaid Reef Marine Park. Drones must not disturb wildlife

 Keep your vessel at least 300m from the front or rear of a whale within a 60° arc, and 100m from the side. If a whale approaches, you must re-establish this distance as soon as possible, by disengaging the vessel's motor or moving away slowly (<6 knots). Separation distances also apply for aircraft (300m), helicopters (500m) and aerial devices such as drones (60m).

Help others do the right thing – share your knowledge of these rules when you are visiting the marine parks.

Thank you for protecting the Rowley Shoals.











Managing the Rowley Shoals

Two separate marine parks help protect the Rowley Shoals and are managed by three government departments. The Rowley Shoals Marine Park includes Clerke and Imperieuse Reefs, both of which have permanent islands above the high-water mark called Bedwell and Cunningham islands. These atolls and islands are in Western Australian coastal waters and are managed by the Department of Biodiversity, Conservation and Attractions and the Department of Primary Industries and Regional Development. Mermaid Reef Marine Park is in Commonwealth waters and is managed by Parks Australia. These three agencies work together to manage the Rowley Shoals, including participating in joint surveillance operations, scientific research projects and education activities.

The Rowley Shoals are further protected by the surrounding Argo-Rowley Terrace Marine Park. For more information about this Australian Marine Park, visit **parksaustralia.gov.au/marine/ parks/north-west/argo-rowley-terrace**



Fish for the future

The Department of Primary Industries and Regional Development legally enforces gear, bag, size and possession limits in zones where

fishing is permitted in the Rowley Shoals (**Recreation and General Use Zones**). This management ensures there will always be fish for the future. It is your responsibility to

know the zones and rules of each marine park.

Download the free Recfishwest or Marine Parks WA apps to access marine park maps and other info. These apps can be used offline once downloaded.

All cod, groper, and wrasse species are fully protected in all zones at the Rowley Shoals. Molluscs (excluding cuttlefish, squid and octopus) and coral species are also fully protected.

Please return undersize or unwanted fish to the water quickly and carefully. Use a wet cloth when handling them and avoid placing them on hot, dry surfaces.

Line fishing

- Is permitted in General Use and Recreation Zones.
- Fishing is not permitted in the Sanctuary and National Park Zones at the Rowley Shoals.

Recreational netting

- Throw nets may be used only in the General Use Zone.
- Recreational set and haul netting are not permitted.

Spearfishing

• Is permitted in General Use and Recreation Zones (excluding Clerke Lagoon Recreation Zone).

Spearfishing (compressed air)

• Is only permitted in the General Use Zone.









Planning your visit

Most visitors to arrive by commercial charter boat between September and December and enjoy an average of 4–7 days at the Rowley Shoals. Commercial operators typically depart from Broome at sunset and arrive at the Shoals in the morning, after spending a night steaming. A call to Broome Visitors Centre on **(08) 9195 2200** is a great way to find out more about what trips are available.

Moorings and anchoring

To protect the reef habitats in the marine parks, it is important that visitors use the public moorings. Moorings are located on the outer edge of Imperieuse and Clerke Reefs and inside Clerke and Mermaid reef lagoons (map inside). The lagoons are accessible via navigable channels. There is no channel at Imperieuse Reef and the central lagoon can only be accessed using small tender vessels under the right tidal conditions. Mermaid Reef includes a designated anchoring area outlined on the map inside. Vessels may only anchor in the designated anchoring area if no moorings are available.

Anchoring is discouraged throughout the Rowley Shoals Marine Park and only allowed on sandy bottom. Great care must be taken not to damage any coral. Anchoring at Mermaid Reef is only permitted within the designated anchoring area except in the case of an emergency.

All moorings must be booked with written permission obtained before arrival. This should be done well in advance of your trip to avoid the disappointment of missing out or risk of getting fined.

Commercial tour operators must obtain a commercial operations licence from the Department of Biodiversity, Conservation and Attractions to visit the Rowley Shoals Marine Park, mooring fees apply.

For further information please call the Parks and Wildlife Service's Broome office on **(08) 9195 5500** or email **rsmp@dbca.wa.gov.au**. If visiting Mermaid Reef Marine Park, commercial tour operators require a commercial tourism licence from Parks Australia – for more information, please visit **parksaustralia.gov.au/marine/activities/ do-i-need-an-approval/tourism**



Above Red-tailed tropicbird.

Activities at the Rowley Shoals

Diving and snorkelling

The Rowley Shoals offer a range of diving and snorkelling experiences including shallow

lagoons, high-speed drift, and deeper reef wall dives. The outside walls of each atoll are alive with hard and soft corals in every imaginable colour, size and shape. Curious giant potato cod and Maori wrasse will likely join you on your dive, while scores of colourful reef fish, trevally, mackerel, tuna and hump headed parrotfish hover in schools.

Wildlife viewing

Humpback whales pass by the Rowley Shoals around July to September on their annual migration to and from calving grounds off the Kimberley coast. Localised upwellings of cool water provide feeding opportunities for small and large species. You are likely to see bottlenose and spinner dolphins cruise around the deep water surrounding the shoals. Populations of large fish and shark species such as hammerheads, marlin and sailfish also live in these deeper waters.

Seabirds feed in the offshore waters, while others breed on the islands. Bedwell Island, on Clerke Reef, is home to the State's only breeding colony of red-tailed tropicbirds who nest among the limestone rubble and driftwood. Occasionally, they are joined by wedge-tailed shearwaters, white bellied sea eagles, ruddy turnstones, sand plovers, eastern reef egrets, various terns and rarely, white-tailed tropicbirds. Bedwell and Cunningham islands at Imperieuse Reef are important resting areas for migratory birds making their mammoth annual flights from as far north as Siberia.







Marine parks – Know your zones

Marine parks help to conserve marine biodiversity and provide special places for people to learn about, enjoy and appreciate the spectacular marine life in Western Australia. To ensure humans and nature can thrive side by side, marine parks are zoned with different activities permitted in each area. You can contribute to the management of the Rowley Shoals by ensuring you know and follow the rules.

On **page 12** there are four zone types at the Rowley Shoals. The map and activity table provide a quick reference guide to the different zones and permitted activities in this area.

Sanctuary Zone (Rowley Shoals Marine Park) and National Park Zone (Mermaid Reef Marine Park)

These 'look but don't take' areas provide the highest level of protection for marine habitats and wildlife, maximising conservation outcomes. You can still enjoy a range of nonextractive activities including boating, swimming, scuba diving, snorkelling and nature watching in these zones. **Fishing is not permitted.**

Recreation Zone (Rowley Shoals Marine Park)

The Rowley Shoals Marine Park recognises these zones as areas of high value for recreational use and enjoyment. Line fishing is permitted but there are restrictions on netting, spearfishing and species that can be taken.

General Use Zone (Rowley Shoals Marine Park)

This is the largest zone in the Rowley Shoals Marine Park, enabling a wide range of activities to occur. Line fishing, recreational netting and spear fishing are permitted is this zone but there are restrictions on species that can be taken.

More information

Department of Biodiversity, Conservation and Attractions Parks and Wildlife Service – West Kimberley District

111 Herbert Street, Broome WA 6725 Ph: (08) 9195 5500

dbca.wa.gov.au

To book or enquire about public moorings email the department at rsmp@dbca.wa.gov.au

Department of Primary Industries and Regional Development – Fisheries

Broome Office Ph: (08) 9193 8600

fish.wa.gov.au

Parks Australia

Email: marineparks@dcceew.gov.au

parksaustralia.gov.au/marine/parks/north-west/mermaid-reef

@ausmarineparks on your favourite social media platform. Tag us in photos of your trip.

Bureau of Meteorology – Weather call Ph: 1300 754 389

bom.gov.au

Department of Home Affairs – Border Watch

Ph: 1800 009 623

abf.gov.au

Photos – Mick Eidam, George Shedrawi/DBCA, Suzanne Long, Eric Matson/AIMS, John Huisman/DBCA, Michael Hourn/DBCA



emergencyplus.com.au

Download the free Emergency+ app before your visit. Use the app in an emergency to call for assistance. If there is no mobile phone coverage you **WILL NOT** be able to call **000** but the app will provide you with your GPS location.



Check for alerts and updates directly related to parks and major trails at **alerts.dbca.wa.gov.au** and for all emergency information in Western Australia at **emergency.wa.gov.au**

Find more park visitor information, book campsites and share your experiences at **exploreparks.dbca.wa.gov.au**





Information current at March 2024. Publication available in alternative format on request.

Rowley Shoals and Mermaid Reef marine parks

Waters

Roch

Island

Australia

Coastal

j o

mit

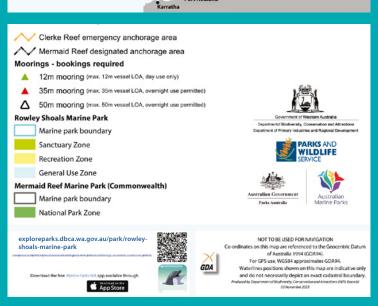
Mooring and Anchoring

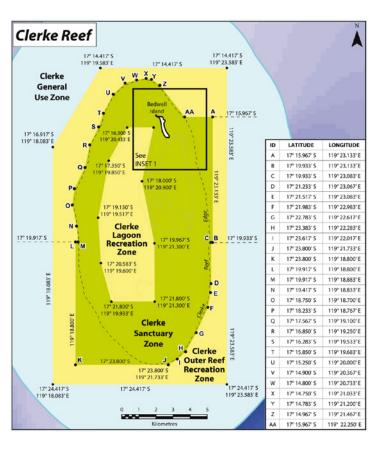
Anchoning is discoursed throughout Rewiery Shoals Marine Park and only allowed on sandy bottom. At Mermaid Reef Marine Park, anchoring is only permitted within the designated anchoring area, except in the case of an emergency. Moorings are available for day and overnight use in both marine parks. Written permission must be obtained prior to anrival and can be booked through the Broome Department of Biodiversity. Conservation and Attractions, Parks and Wildlife Service office on (08) 9195 S500 or <u>sampedicawagovau</u>, Detailed mooring maps are available from the Broome Department of Biodiversity, Conservation and Attractions, Parks and Wildlife Service office.

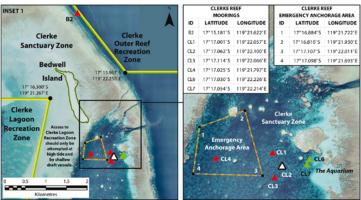
Island Reserves

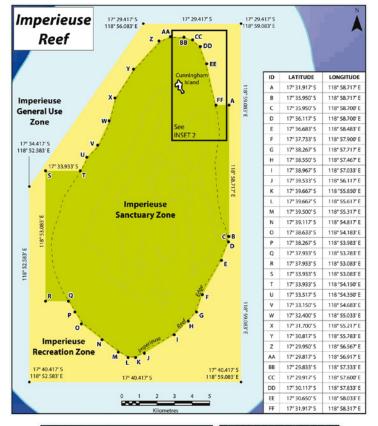
Cunningham island on Imperieuse Reef and Bedwell Island on Clerke Reef are both Crown Reserves for the purpose of a marine park. Both Islands are managed by the Department of Biodiversity, Conservation and Attractions, Parks and Wildlife Service. Access is limited to daylight hours and lighting of fires is not permitted. Please take care not to distub nesting red-failed tropic binds on Bedwell Island by keeping a minimum distance of 10 metres. The construction of artificial rocks here is prohibited.





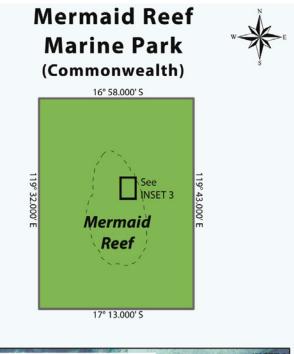


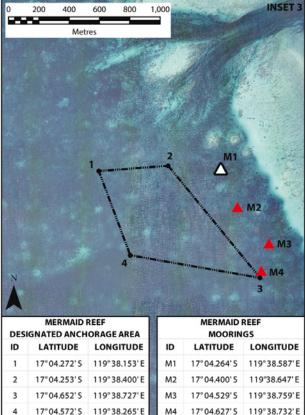












	ACTIVITIES	ROWLEY :	ROWLEY SHOALS MARINE PARK	INE PARK	MERMAID REEF MARINE PARK (commonwealth)	 This table is for necreational activities only. For information on permissible commercial activities contact the numbers below or refer to Rowley
	X = Not permitted	SANCTUARY ZONE	RECREATION ZONE	GENERAL USE ZONE	National Park Zone (IUCN II)	 Frishing for a management risin available at www.dbca.wrg.opv.ur 2. Fishing for at cods (Semanlabei, gropers Cerronaldan and www.sce.fl. dhridden's including
	Fishing from guided charter vessels ^{2, 6}	×	>	>	×	potato cod (Epinephelus tukula), rock cod (Lotella rhacina) and related species, hump-head Maori
	Line fishing (including trolling) ^{2, 3, 6}	×	>	>	×	wrasse (cnerrivus unouacus), queernaana groper (Epinephelus fanceolatus), coral trout (Plectropomus sp.) and moilluscs (except squid, octopus and
	Rock lobster fishing ^{3, 4, 6}	×	>	>	×	cuttlefish) is not permitted within the Rowley Shoals Marine Park. For further details visit www.fish.wo.gov.cu
Э	Throw netting ^{5, 6}	×	×	>	×	 A fishing licence is required for fishing from boats. Becreational fishing rules anoly including han and
D	Haul and Set netting ^{5, 6}	×	×	×	×	size limits, species and gear restrictions. For further details visit www.fish.wc.gov.ou
פחו	Spearfishing - breath-hold only ⁶ (No SCUBA or hookah)	×	✓ (except in Clerke Lagoon Recreation Zone)	>	×	 A fishing licence is required is required and seasonal cosures may apply. For further details visit www.fish.wa.gov.cov
N	Spearfishing - on compressed air ⁶	×	×	>	×	A fishing licence is required for the use of throw nets. Set and haul netting is not permitted in the
101	Coral, shell and specimen collecting (alive and dead)	×	×	×	×	Rowley Shoals Marine Park. For further details refer to the Recreational Net Fishing Guide available at www.fish.wo.gov.ou
۲V	Aquarium fish collecting	×	×	×	×	Size limits apply. For further details visit www.fish.ws.ocy.cu
# 3	Diving, snorkelling, swimming	>	>	>	>	7. Minimising environmental impact from vessels is of
св	Boating, yachting and non-motorised water sports	>	>	>	>	the utmost importance. Heave use the overhight moorings where possible instead of anchoring. Moorings must be booked in advance to avoid
ВE	Anchoring ⁷	>	>	>	K (except in designated anchoring area — see INSET 3)	consequences in interpret the economy concernance of the consequences of a provide the consequence of the infingement. Detailing to do so may risk an infingement. Detailing the monoing many are available from the Broome Department of Biodiversity. Conservation and Arita-ctions, Parts and Wallife
	Wildlife viewing ⁸	>	>	>	>	
	Feeding fish and/or wildlife	×	×	×	×	 Judget to the Contervacion and Lana management Act 1994 and Mildlife Conservation Act 1950.
	Sullage and waste discharge ⁹	×	X (see note 9)	X (see note 9)	×	No discharge of sewage in lagoons or within one nautical mile (1.85km) off reef edge.
	Department of Biodiversity, Conservation and Attractions (DBCA). Parks and Wildlife Service Broome - (08) 9195 5500	vice	Contacts: Department of Primary Regional Developme Broome District Offic (08) 9193 86	Contacts: Department of Primary Industries and Regional Development (DPIRD) Broome District Offica - Fisheries (08) 9193 8600	Departn Ma	Department of Transport (Broome Office) - (08) 92:16 8:240 Marine Safety Hotine - 13 11 56



